Phenology of different vegetation types in the dry forest of Andohahela National Park, southeastern Madagascar

Tahiana Andriaharimalala^{1,2}, Edmond Roger¹, Charlotte Rajeriarison¹ & Jörg U. Ganzhorn²

¹Département de Biologie et Ecologie Végétales, Faculté des Sciences, Université d'Antananarivo, BP 906, Antananarivo 101, Madagascar E-mail: tahianaa@gmail.com; rogeredmond1@yahoo. fr ; charlotte.rajeriarison@moov.mg ²Department of Animal Ecology and Conservation, University of Hamburg, Martin-Luther-King-Platz 3, 20146 Hamburg, Germany

E-mail: ganzhorn@zoologie.uni-hamburg.de

Abstract

This paper presents results from 20 months of phenological observations in three vegetation formations of the dry part of Andohahela National Park, southeastern Madagascar. Data were recorded from September 2007 to April 2009. Patterns of leafing, flowering, and fruiting were documented for 668 individual trees of 77 species from 32 families growing in xerophytic bush, gallery and transitional forests. Data were recorded twice per month in 13 plots of 500 m² each. The tree phenologies in the different types of vegetation were analyzed for relationships to season, ambient temperature, relative humidity, day length, and insulation. Most of the species had leaves in the wet season. Leaf fall occurred throughout the year but was pronounced during the dry season. Flowering and fruiting were strongly seasonal. Flowering peaked at the end of the dry and the beginning of the rainy season. Most trees produced fruits at the beginning and during the rainy season. Some species produced fruits during the dry season.

Key words: Phenology, phenophase, dry forest, Andohahela, Madagascar

Résumé détaillé

Cette étude décrit la phénologie des arbres (feuilles, fleurs et fruits) dans trois types de formations végétales de la partie sèche du Parc National d'Andohahela. Treize quadrats mesurant chacun 500 m² ont été installés dans les sites d'étude dont huit dans le fourré xérophile, trois dans la forêt galerie et deux dans la forêt de transition. Six cent soixante et huit arbres appartenant à 77 espèces et 32 familles ont été observés deux fois par mois entre septembre 2007 et avril 2009. La présence de feuilles, de fleurs et de fruits sur chaque individu sélectionné a été notée.

Pour l'analyse des données obtenues, des phénogrammes et des graphes synthétisant chaque phénophase (feuillaison, floraison et fructification) ont été élaborés. Ils indiquent mensuellement chaque espèce qui est susceptible de porter des feuilles, des fleurs et des fruits pendant la période d'étude. Les relations entre chaque phénophase et les données stationnelles du milieu en termes de longueur du jour, d'humidité relative et de la température ambiante ont été analysées en utilisant un test de corrélation.

Les résultats obtenus ont montré l'absence de grandes différences entre l'apparition de chaque phénophase entre les trois types de végétation. En général, chaque phénophase est annuelle. Les feuilles sont présentes de novembre/décembre jusqu'au mois de mai, correspondant à la saison chaude et humide et où le jour est long. Pendant la saison sèche (juin à octobre/novembre), la chute des feuilles semble être continue pour la plupart des espèces. La floraison et la fructification sont saisonnières. Par ailleurs, même si la présence de feuilles ou de fruits varie le long de l'année, la plupart des espèces fleurissent à la fin de la saison sèche, juste avant les premières pluies. Les pics correspondent à la période de défeuillaison avant la saison de pluies : d'août à novembre. Pour certaines espèces la floraison s'effectue pendant la saison chaude et est liée à l'activité des bourgeons et de la longueur du jour. Le pic de fructification est visible entre le mois d'octobre et janvier. Cette période coïncide à la saison chaude et humide qui est une bonne période pour la dispersion des graines par les animaux et leur germination. L'apparition de chaque phénophase est donc basée directement aux variations écologiques annuelles du milieu et au besoin de chaque type de végétation.

Mots clés : Phénologie, phénophase, forêt sèche, Andohahela, Madagascar

Andriaharimalala, T., Roger, E., Rajeriarison, C. & Ganzhorn J. U. 2012. Phenology of different vegetation types in the dry forest of Andohahela National Park, southeastern Madagascar. *Malagasy Nature*, 6: 24-45.

Introduction

In Madagascar, relief, altitude, and soil type have a significant impact upon the distribution and adaptation of the island's flora and fauna (Carbonnell, 1963). Climate change imposes new constraints on the biota and evokes various forms of responses (Adger et al., 2005). Plant phenology, the science of natural recurring events, is a good indicator of climate change as it can be recorded with high-temporal resolution and thus, changes in leafing, flowering, and fruiting of plants can illustrate climate change impacts on the natural vegetation (Menzel et al., 2006). The different phenophases of plants are determined by temperature and/or photoperiod; particularly in temperate zones (Menzel, 2002). Irradiance also varies seasonally in relation to cloud cover, day length, and solar angle (Wright & van Schaik, 1994). The three phenophases (leafing, flowering, and fruiting) are not independent in individual woody plants (van Schaik et al., 1993). The various boundary conditions result in an enormous variety in temporal patterns of flowering and fruiting of trees in tropical forests in general (van Schaik et al., 1993) as well as in Madagascar (Bollen & Donati, 2005).

The goal of this study was to collect and to compare data on tree phenology and to determine the period and the duration of each phenophase in different types of vegetation along an environmental gradient in the dry western part of the Andohahela National Park, southeastern Madagascar. This area contains a variety of vegetation formations ranging from xerophytic bush to evergreen humid rain forest (Goodman, 1999; Rakotomalaza & Messmer, 1999; Andriaharimalala *et al.*, 2011; Rakotondranary *et al.*, 2011).

Specific aims were: (I) to record the phenophases of different tree species in different types of vegetation; (II) to explore possible correlations between the percentage of plant species in different phenophases and monthly means of day length (h), relative humidity (%), and ambient temperature (°C); (III) to compare the phenology of individuals of the same species growing in different types of vegetation; and (IV) to compare our data with the results from other areas in Madagascar.

Materials and methods Study site

The study was carried out in the Andohahela National Park located, between the "Anosy" and the "Androy" region in the southeast of Madagascar (between 46°32'E, 24°30'S and 46°55'E, 25°02'S). It currently covers 78 220 ha (MNP, 2003) and is divided in three non-contiguous "parcelles" (Goodman, 1999; Helme & Rakotomalaza, 1999; Rakotomalaza & Messmer, 1999; MNP, 2003; Rasoarimanana, 2005). This area has a unique concentration of different types of habitats and species of southeastern Madagascar. They fall into three main categories of ecosystems: evergreen rainforest, xerophytic bush, and transitional forest, crossed by gallery forest along permanent or ephemeral streams (MNP, 2003). Our study was performed in the western part of the park in "parcelle 2". The phenological sampling plots were established in the dry forest around five villages: Ambatoabo, Ankoba, Ihazofotsy, Mangatsiaka, and Tsimelahy. The coordinates of the plots are given in Table 1.

Village	Site identification	Vegetation	Latitude (S)	Longitude (E)	Altitude (m)
Ihazofotsy	А	Xerophytic bush	24°50.317'	46°31.629'	90
	E	Xerophytic bush	24°49.703'	46°32.319'	75
Ambatoabo	В	Xerophytic bush	24°49.245'	46°40.085'	160
	А	Gallery forest	24°49.103'	46°40.271'	150
Ankoba	А	Gallery forest	24°47.763'	46°41.100'	160
	В	Xerophytic bush	24°48.069'	46°41.365'	240
	С	Xerophytic bush	24°47.700'	46°41.344'	190
Mangatsiaka	А	Xerophytic bush	24°57.878'	46°33.381'	120
	В	Xerophytic bush	24°58.068'	46°33.818'	80
	С	Xerophytic bush	24°57.992'	46°33.176'	110
Tsimelahy	А	Gallery forest	24°57.334'	46°37.135'	100
	В	Transitional forest	24°57.053'	46°37.082'	170
	D	Transitional forest	24°57.278'	46°36.882'	170

Table 1. Characteristics and location of the different phenological plots in the Andohahela National Park. Site identifications A, B, C, D, and E refer to plots described by Andriaharimalala *et al.* (2011).

Phenological records

Phenological patterns were recorded in 13 plots of 500 m² each, the size suggested by Hemingway & Overdorff (1999). Due to constraints imposed by the shape of different habitats, plots measured 5 x 100 m² in xerophytic bush and in the transitional forest and 10 x 50 m² in gallery forest because it was impossible to fit a continuous plot of 100 m length in the gallery forests remaining at these sites. Eight plots were located in the xerophytic bush, three in the gallery forest, and two in the transitional forest (Table 1). Each woody plant (tree or shrub) with a stem diameter at breast height (dbh) ≥ 10 cm was colored and marked with a numbered flagging tag. Their phenology was recorded twice per month from September 2007 through April 2009. Observations were made with the help of one field assistant and one agent from Madagascar National Parks (MNP). We recorded only the presence or absence of leaves, flowers, and fruits on each individual tree. We chose this simple method to allow for long term monitoring by different investigators and to facilitate comparison between studies (Ratovonamana et al., 2011). Analyses are based on species. Our methodology of recording follows Ratovonamana et al. (2011). According to their definition, a plant species was considered to have entered a specific phenophase when 25% of the individuals of the species in question had entered that state. If a species matched this criterion only for one half of the month, the plant part in question (leaves, flowers, fruits) was considered to be present in that month. The community-level phenology of the different vegetation types is described as the percentage of plant species that were in a given phenophase.

Meteorological measurements

Climatic conditions vary between the three "parcelles" of Andohahela National Park. "Parcelle 1" belongs to the eastern region that is hot and humid with an annual precipitation between 1 500 and 2 000 mm and without any dry month (Vincelette *et al.*, 2007; rainfall recorded in the city of Tolagnaro). Dry months were defined as months with less than 50 mm of rain. The driest conditions are observed in the "parcelle 2" where our study was located. There, the dry season lasts for 5 to 6 months with an annual precipitation between 600 and 700 mm. Detailed records of rainfall are not available for the study area. The closest contemporary records are from Berenty, about 30 km west of "parcelle 2" (Jolly *et al.*, 2002). There, annual

rainfall varied between 317 and 894 mm between 1983 and 2000. Monthly average rainfall was above 50 mm in the months of November to February. In Petriky, located some 30 km southeast of "parcelle 2", the months with more than 50 mm of rain extend up to July (Vincelette *et al.*, 2007). The rainfall pattern of "parcelle 2" is somewhere between these two rainfall patterns. Based on the rainfall pattern during our study, we consider the dry season to extend between April and November and the wet season from December to March. The climate in "parcelle 3" is intermediate between the extremes of "parcelles" 1 and 2. There, annual precipitation is 700 to 800 mm (MNP, 2003; Rasoarimanana, 2005).

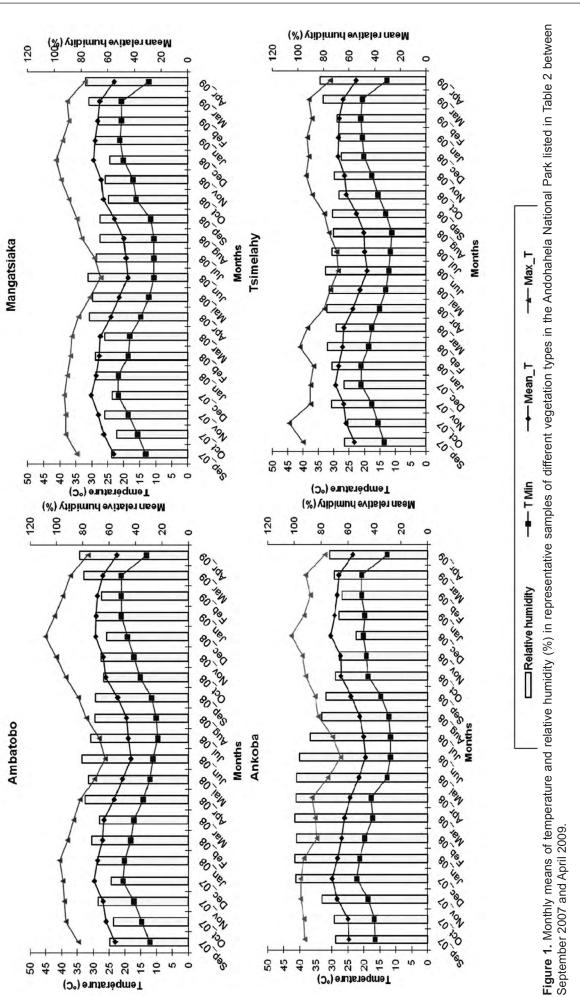
We measured air temperature (in °C) and relative humidity (in %) in the different habitat types with data loggers (Hygrochron IButton/DS1923, Dallas Semiconductor, USA) placed in shaded places at the different study sites. Loggers were programmed to record data every two hours (Rakotondranary et al., 2011). Monthly means were calculated based on daily means of relative humidity (%) and mean temperature (°C). The daily minimum and maximum temperatures were also averaged per month. Data were analyzed with Excel. Variation in day length (h) and insolation (W/m²) with the sun at its highest position were taken from the Astronomical Application Department U.S Naval Observatory (http://aom.giss.nasa.gov/srlocat. html) by using central geographical coordinates of the study region (46°40'E, 24°49'S).

Statistical analyses

Spearman's rank correlations (r_s) were computed between the percentage of species in each phenophase (leafing, flowering, and fruiting) and between phenophases and the monthly means of day length (h), mean relative humidity (%), and mean temperature (°C) (Morellato *et al.*, 2000). The phenological characteristics for different species in the different types of vegetation were compared as well. Data from the different plots were pooled for the different vegetation types. All statistical tests were carried out with SPSS 17 for Windows.

Results Abiotic conditions

In Figure 1 we show the monthly minimum, mean and maximum temperatures (°C), and the mean relative humidity (%) for each vegetation type between September 2007 and April 2009. During the study period, relative humidity varied substantially. The



highest temperatures were observed in December. At all sites, temperature during the wet season was higher than during the dry season (Table 2). In Figure 2 we present the variation of day length (h), and Figure 3 the insulation with sun at its highest position (W/m^2) . In the region, the longest day has 13.5 h and the shortest day has 10.8 daylight hours.

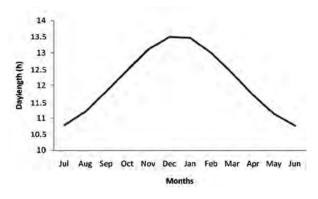


Figure 2. Variation of day length in the study region (46°40'E, 24°49'S) (from http://aom.giss.nasa.gov/ srlocat.html).

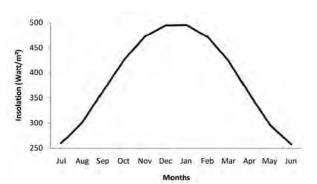


Figure 3. Variation of the insulation at noon in Watt per m² (b) in the study region (46°40'E, 24°49'S) (from http:// aom.giss.nasa.gov/srlocat.html).

Phenology

At all study sites, 668 trees of 77 species and 32 families were included in the phenological plots. Analyses were based on species. Sixty one species were monitored in the xerophytic bush; 14 species in the gallery forest; and 15 in the transitional forest (Appendix 1).

Table 2. Temperature (°C) and relative humidity (%) in different vegetation types of the Andohahela N	lational Park.
Values are means \pm standard deviation. N = number of months.	

Vegetation	Locality	Season	Mean humidity (%)	Maximum temperature (°C)	Mean temperature (°C)	Minimum temperature (°C)
Xerophytic	Mangatsiaka	Dry (n = 12)	65.7 ± 6.0	34.7 ± 4.9	23.2 ± 2.7	14.0 ± 2.2
bush		Wet (n = 8)	65.8 ± 7.4	38.2 ± 1.3	28.0 ± 0.9	20.1 ± 1.3
Gallery	Ambatoabo	Dry (n = 12)	67.9 ± 6.4	34.9 ± 4.1	23.8 ± 2.9	15.2 ± 3.0
forest		Wet (n = 8)	70.5 ± 8.1	38.0 ± 2.6	28.2 ± 1.5	20.1 ± 1.5
Transitional	Tsimelahy	Dry (n = 12)	70.9 ± 5.6	34.0 ± 3.8	23.3 ± 3.1	13.6 ± 2.8
forest		Wet (n = 8)	72.6 ± 6.1	38.0 ± 1.6	28.4 ± 1.0	20.3 ± 1.3
Xerophytic	Ankoba	Dry (n = 12)	80.6 ± 11.9	34.0 ± 4.4	22.8 ± 2.7	14.3 ± 2.7
bush		Wet (n = 8)	80.7 ± 17.2	37.6 ± 2.79	27.4 ± 2.1	19.1 ± 2.5

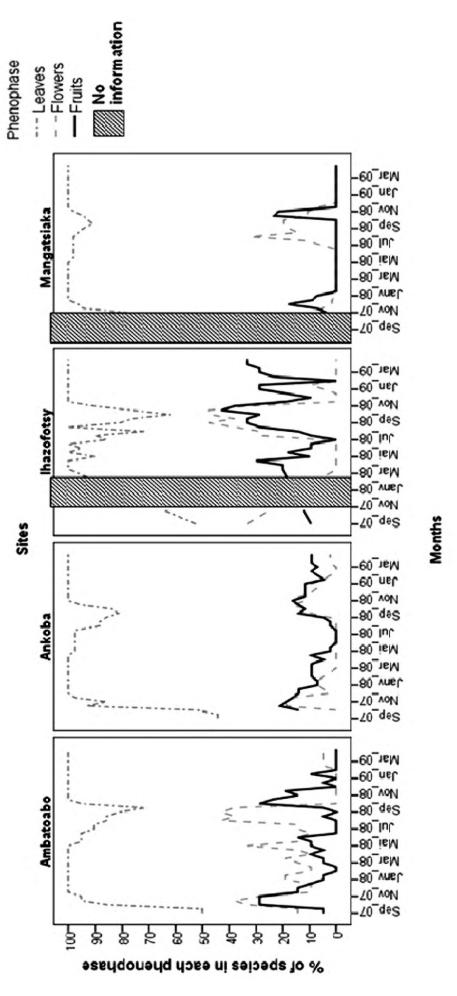
Community level analysis

Xerophytic bush

The phenologies of the species recorded in the xerophytic bush are summarized in Appendix 2. On a community level, the number of species with leaves varied seasonally. During the dry season, some species lost their leaves. During the wet season (October/November to April), more than 92% of the plant species had leaves. Over the course of the year, flowering was inconsistent between sites but at all sites, maximum flowering occurred in and towards the end of the dry season between July and October. The presence of fruits varied between years. Fruiting followed the flowering period with most trees fruiting at the end of the dry and during the wet season (Figure 4).

Gallery forest

The phenology of the species recorded in the gallery forests are summarized in Appendix 3. During the 20 months of phenological observation, most of trees had leaves except for a short period at the end of the dry season when about half of the species lost their leaves. The minimum number of tree species with leaves was observed at Ankoba in October 2007 with 47.3% having leaves. The main period of flowering was similar in Ambatoabo and Ankoba, where trees flowered at the end of the dry and the beginning of the wet season. In Tsimelahy, very few tree species of the phenological plot were actually recorded with flowers except between the second half of November and the end of December 2007 (49.6%). The fruiting period is similar at all three sites. It started at the beginning





of the rainy season and lasted from November until March/April. However, a peak of fruiting was observed by the end of July 2008 (Figure 5).

Transitional forest

The phenology of the species recorded in the transitional forest of Tsimelahy is summarized in Appendix 4. This type of vegetation, leaves were present throughout the year except for two short periods in May and September, when 15-20% of the

trees lost their leaves. Flowering seemed to have been inconsistent between years. In 2007 flowering extend from the middle of the dry season into the wet season while in 2008 there was a sharp flowering peak in July but no flowering afterwards. Similarly, fruits were present at least from November 2007 to January 2008, but in the wet season from November 2008 to March 2009 next to no trees were recorded to have had fruits (Figure 6).

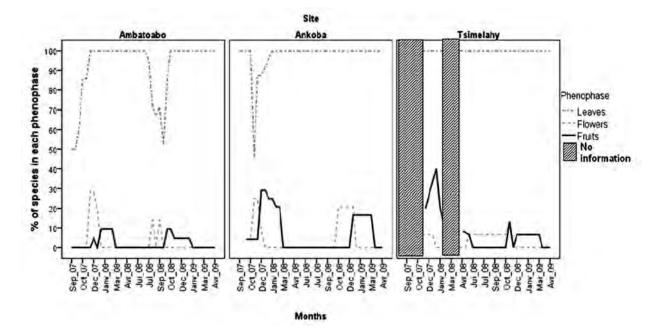
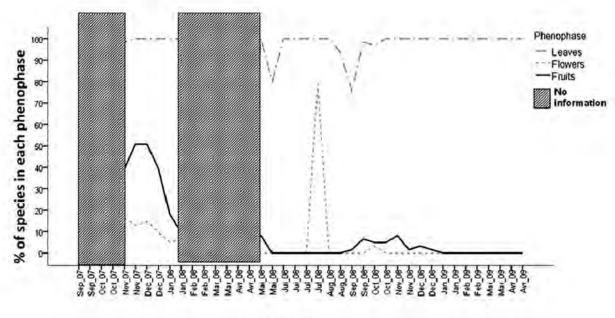


Figure 5. Monthly variation of each phenophase in three gallery forests in the Andohahela National Park; dotted line: leaves; stippled line: flowers; solid line: fruits; gray bars: no data available.



Months

Figure 6. Monthly variation of each phenophase in the transitional forest at Tsimelahy in the Andohahela National Park; dotted line: leaves; stippled line: flowers; solid line: fruits; gray bars: no data available.

Correlation between phenophases and climatic conditions

To investigate correlations between the three phenophases and day length, relative humidity and temperature, we summarized the monthly means for all years into single values per month (Figures 7, 8 & 9).

Day length and phenophases

Leafing period showed a clear relation with increasing day length. The percentage of species with leaves increased in November/December (Figure 7a). The presence of flowers varied in relation to day length. The minimum was observed during the short day length (day length < 12 hours) between January and June and the maximum between September and November, when the days become longer (Figure 7b). The number of species with fruits was correlated with day length in the gallery forest ($r_s = 0.72$; n = 12 months for all correlations; P < 0.05), but not in the xerophytic bush and transitional forest ($r_s = 0.57$ and 0.52; respectively P > 0.05). The percentage of trees with fruits is high when the days are longer than 12 hours (November and January).

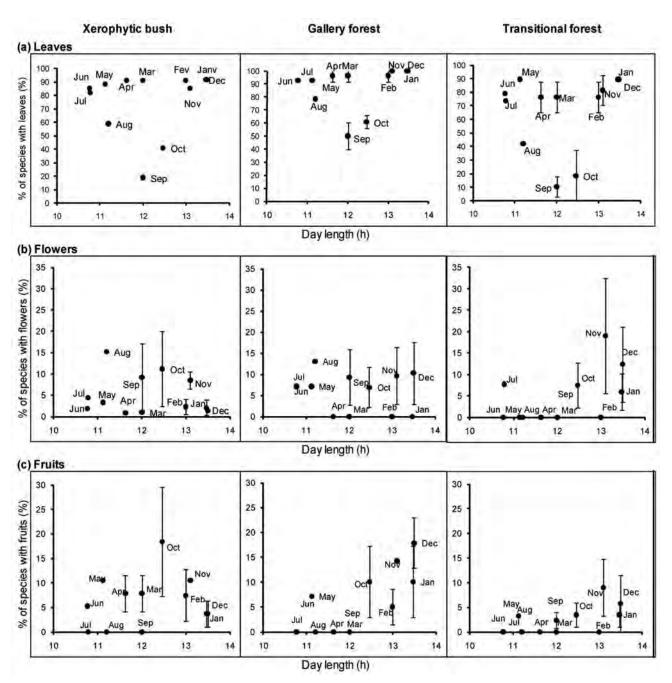


Figure 7. Day length in relation to the monthly averages of species with a) leaves, b) flowers, and c) fruits in each vegetation type in the Andohahela National Park.

Mean relative humidity and phenophases

Figure 8a shows the relations between the mean relative humidity and the number of species with leaves in the xerophytic bush and the gallery forest ($r_s = 0.74$ and 0.70, respectively; P < 0.05). The correlation was not significant in the transitional forest ($r_s = 0.37$, P > 0.05). Flowering is negatively correlated with the humidity in the gallery forest ($r_s = -0.76$; P < 0.05). However, there was no significant correlation in the xerophytic bush ($r_s = -0.50$) and in the transitional forest ($r_s = -0.48$; P > 0.05; Figure 8b). No significant correlation were found between the

number of species with fruits and the humidity in any of the vegetation types (xerophytic bush: $r_s = 0.15$; gallery forest: $r_s = -0.16$; transitional forest: $r_s = -0.51$; *P* > 0.05 for all these correlations; Figure 8c).

Mean temperature and phenophases

Temperature was significantly correlated with the leaf patterns in the xerophytic bush ($r_s = 0.62$; P = 0.05); the gallery forest ($r_s = 0.71$; P < 0.05), but not in the transitional forest ($r_s = 0.50$; Figure 9a). Mean temperature did not show any significant correlation with flowering (xerophytic bush: $r_s = -0.37$; gallery

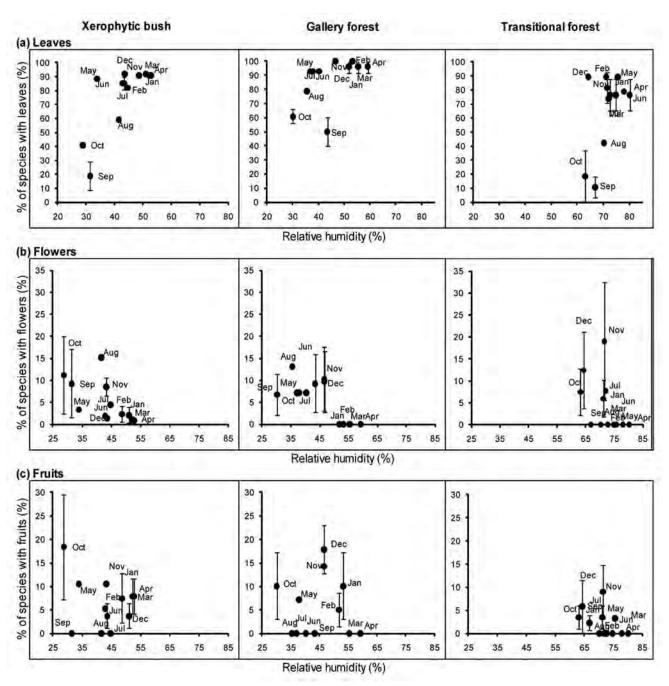


Figure 8. Mean monthly relative humidity in relation to the monthly averages of species with a) leaves, b) flowers and c) fruits in each vegetation type of the Andohahela National Park.

forest: $r_s = 0.28$; transitional forest: $r_s = 0.31$; P > 0.05; Figure 9b). The proportion of species in fruit was correlated significantly with the mean temperature in the gallery forest ($r_s = 0.88$) and the transitional forest ($r_s = 0.80$) but not in the xerophytic bush ($r_s = 0.42$) (Figure 9c).

Species level

Comparisons between phenophases of species growing under different conditions but under the same day length and similar temperature provide the means to assess the role of relative humidity for leaving, flowering, and fruiting. The analyses on the species level were restricted to species that occurred in more than one vegetation type. Three species were shared between the xerophytic bush and the gallery forest. These were Cerbera venenifera (Apocynaceae), Terminalia seyrigii (Combretaceae), and Helmiopsis hily (Malvaceae). Fourteen shared between xerophytic species were the bush and the transitional forest: Albizia viridis (Fabaceae), Alluaudia ascendens (Didiereaceae), Androya decaryi (Buddlejaceae), Canthium sp. (Rubiaceae), Capuronianthus 1 mahafalensis (Meliaceae), Cedrelopsis grevei (Ptaeroxylaceae), Commiphora brevicalyx (Burseraceae), Dicoma

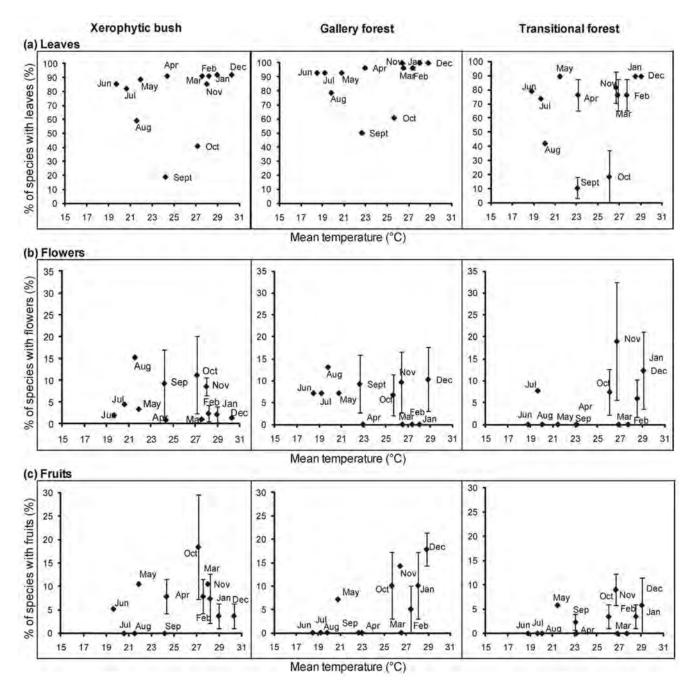


Figure 9. Mean temperature in relation to the monthly average of species with leaves, flowers and fruits in each vegetation type of the Andohahela National Park.

mirtyfolia grandidieri (Asteraceae), Diospyros (Ebenaceae), Euphorbia leucodendron, Ε. stenoclada (Euphorbiaceae), Opercularia decaryi (Anacardiaceae), Rhigozum madagascariense (Bignoniaceae), and Vaughania interrupta (Fabaceae). No species were shared between the gallery forest and the transitional forest. The leafing season of species started at the same time in all three types of vegetation. The onset of flowering and fruiting of the species occurring in more than one type of vegetation varied inconsistently between the xerophytic bush and the gallery and the transitional forest.

Discussion

The forests of southern Madagascar display different phenological patterns, along a gradient from east to west (Bollen & Donati, 2005; Ratovonamana *et al.*, 2011). Phenological phenomena vary in time and space, in relation to seasons and the status of each individual tree (Newstrom *et al.*, 1994). Among abiotic factors, water availability is most important as all plants need water for their survival. However, the conditions that plants perceive as a drought can vary in relation to temperature, humidity, and the availability of water in the soil (van Schaik *et al.*, 1993). The objectives of the present study were to explore the relationships between phenological characteristics of tree species and tree communities and various abiotic environmental conditions.

In Andohahela National Park, trees had leaves during the hot and humid season. Leaf drop was observed during the dry season between August and September and, hence, before the rainy season. Leafing patterns varied between the different vegetation types, but leaf flushes were concentrated at the beginning of the rainy season. Leaf fall was asynchronous between plants but is concentrated during the driest part of the year from August to October. This seems to be a general pattern as leaf production, which often coincides with peak irradiance when water is available (Lieberman, 1982; Wright & van Schaik, 1994; Sorg & Rohner, 1996). Though in relatively small quantities, it appears that rain is needed to induce leafing in other Malagasy dry forests (Sorg & Rohner, 2002).

Flowering and the subsequent production of fruit can be triggered by changes in photoperiod with some species flowering with declining day length, others with increasing day length, and some without relationship to day length. Within this framework, temperature thresholds initiate the actual onset of flowering (Sitte et al., 2002). Changing climatic conditions might thus affect the onset of flowering and fruit production with far reaching consequences for animal consumers (Begon et al., 1990). In Andohahela, flowering occurred during the time of leaf fall (July/August - September) and before the rainy season. In more mesic dry deciduous forests, many species also flower during the dry season before the first rains (Sorg & Rohner, 1996) with subsequent fruiting peaks (van Schaik et al., 1993). Here, the flowering cycles showed substantial variation over the year. Some species had no flowers while others flowered at different times of the year in different types of vegetation. The presence of flowers was irregular; the flowering cycle could stop and be resumed in the same year but after a long interruption (Rohner & Sorg, 1987). This may be a consequence of the growing conditions, other external factors or the physiology of each species that are unlikely to reproduce regularly. In general, flowering (and subsequent fruiting) was related more to day length than to the current abiotic conditions.

Most species were observed having fruits at the end of the dry season (September/October) and the first part of the rainy season (December). Most dry forest species are seasonal in their production of mature fruits (Frankie *et al.*, 1974). The majority of wind-dispersed species ripen and release fruits near the end of the dry season (Howe & Smallwood, 1982). However, several species with a late flowering period also produced fruits between April and May (at the end of the rainy season).

The data from Andohahela National Park differed from Tsimanampetsotsa National Park, a site located further west with identical day lengths but distinctly less annual rainfall. There, the maximum vegetation activity occurred between December and June (Ratovonamana et al., 2011). In Andohahela National Park, the onset and the end of flowering and fruiting were one month earlier than in Tsimanampetsotsa National Park. At both sites, leafing was correlated with the wettest period of the year and the peak was during the rainy season (December-March). Flowering was divided in two seasons. Most of the species had flowers during the dry season. Some species flowered before the rainy season. Fruiting patterns occurred in two peaks that coincided with the end of the dry season and the beginning of the rainy season. This corresponds to high temperatures and days longer than 12 hours. In many cases, higher temperatures speed up plant development (Saxe et al., 2001). During the fruiting period, several animal

species are notably active. Thus, food availability is higher during the wet than during the dry season (Wright, 1999; Bollen & Donati, 2005).

Apart from abiotic conditions, plants occupying the same above-ground stratum and the same soil horizons are likely to compete over water, thus adding biotic interactions to the abiotic boundary conditions that affect plant phenology (Seghieri *et al.*, 1995). These biotic effects ought to be most pronounced in an environment where water is limiting. This component was not considered here but might be of interest in subsequent studies.

Conclusion

In extreme southeastern Madagascar, phenological patterns vary in relation to local conditions that are most likely to be related to water availability. Leaf production seems to be linked to day length, though day length is highly correlated to various abiotic conditions, such as temperature and rainfall. These correlations make analyses of causal relationships impossible without experimental approaches. Nevertheless. while small-scale comparisons between vegetation formations within the Andohahela National Park did not reveal clear differences between vegetation types, an inter-site comparison between Andohahela and the even drier Tsimanampetsotsa National Park revealed clear differences in the timing of leaf production and flowering. These patterns are likely due to differences in abiotic conditions (most likely rainfall) as both sites are subject to the same photoperiodic regime.

Acknowledgments

We would like to thank Madagascar National Parks in Tolagnaro and the Commission CAFF/CORE, Direction of Environmental, and Tourism for research permits. The study was carried out under the Accord de Collaboration between ANGAP (now Madagascar National Parks [MNP]), the Department of Plant Biology and Ecology (University of Antananarivo) and the Department of Animal Ecology and Conservation (University of Hamburg). We thank our collaborators from the various villages and the staff from MNP for their help in data collection. In particular we thank Hery Jean Noel, Laudin, Mananjara, Mosa Vonjoloke, Damy Manantsiry, Ijo Fiadana, and R. Norlin. Special thanks to Marie Jeanne Raherilalao, Laurent Gautier, and Joelisoa Ratsirarson for their comments on the manuscript. We acknowledge the DAAD and the DFG

Ga342/14 for financing this project and thank all the persons who supported us during our fieldwork.

References

- Adger, W. N., Arnell, N. W. & Tompkins, E. L. 2005. Successful adaptation to climate change across scales. *Global Environmental Change*, 15: 77-86.
- Andriaharimalala, T., Roger, E., Rajeriarison, C. & Ganzhorn, J. U. 2011. Analyse structurale des différents types de formation végétale du Parc National d'Andohahela (Madagascar) comme habitat des animaux. *Malagasy Nature*, 5: 39-58.
- Begon, M., Harper, J. L. & Townsend, C. R. 1990. *Ecology*. Blackwell Scientific Publications, Boston.
- Bollen, A. & Donati, G. 2005. Phenology of the littoral forest of Sainte Luce, southeastern Madagascar. *Biotropica*, 37: 32-43.
- Carbonnell, M. 1963. Les formations végétales du Sud Est de Madagascar. *Etudes Rurales*, 8: 84-91.
- Frankie, G. W., Baker, H. G. & Opler, P. A. 1974. Comparative phenological studies of trees in tropical wet dry forest in the lowland of Costa Rica. *Journal of Ecology*, 62: 881-919.
- **Goodman, S. M. 1999.** Description of the Réserve Naturelle Intégrale d'Andohahela, and the 1995 biological inventory of the reserve. In A floral and faunal inventory of the Réserve Naturelle Intégrale d'Andohahela, Madagascar: With reference to elevational variation, ed. S. M. Goodman. *Fieldiana: Zoology*, new series, 94: 1-9.
- Helme, N. A. & Rakotomalaza, P. J. 1999. An overview of the botanical communities of the Réserve Naturelle Intégrale d'Andohahela, Madagascar. In A floral and faunal inventory of the Réserve Naturelle Intégrale d'Andohahela, Madagascar: With reference to elevational variation, ed. S. M. Goodman. *Fieldiana: Zoology*, new series, 94: 11-23.
- Hemingway, C. A. & Overdorff, D. J. 1999. Sampling effects on food availability estimates: Phenological method, sample size, and species composition. *Biotropica*, 31: 354-364.
- Howe, H. F. & Smallwood, J. 1982. Ecology of seed dispersal. Annual Review of Ecology and Systematic, 13: 201-228.
- Jolly, A., Dobson, A., Rasamimanana, H. M., Walker, J., O'Connor, S., Solberg, M. & Perel, V. 2002. Demography of *Lemur catta* at Berenty Reserve, Madagascar: Effects of troop size, habitat and rainfall. *International Journal of Primatology*, 23: 327-353.
- Lieberman, D. 1982. Seasonality and phenology in a dry tropical forest in Ghana. *Journal of Ecology*, 70: 791-806.
- Menzel, A. 2002. Phenology: Its importance to the global change community: An editorial comment. *Climate Change*, 54: 379-385.
- Menzel, A., Sparks, T. H., Estrella, N., Koch, E., Aasa, A., Ahas, R., Alm-Kübler, K., Bissolli, P., Braslavska, O., Brieede, A., Chmielewski, F. M., Crepinsek, Z.,

Curnel, Y., Dahl, A., Defila, C., Donnelly, A., Filella, Y., Jatczak, K., Mage, F., Mestre, A., Nordli, O., Penuelas, J., Pirinen, P., Remisova, V., Scheifinger, H., Striz, M., Susnik, A., Van Vliet, A. J. H., Wielgolaski, F.-E., Zach, S. & Zust, A. 2006. European phenological response to climate change matches the warming pattern. *Global Change Biology*, 12: 1969-1976.

- **MNP. 2003.** Plan de gestion de la conservation du Parc National Andohahela. Madagascar National Parks (MNP), Toliara.
- Morellato, L. P., Talora, D. C., Takahasi, A., Benke, C. C., Romera, E. C. & Zipparro, V. B. 2000. Phenology of Atlantic rain forest trees: A comparative study. *Biotropica*, 32: 811-823.
- Newstrom, L. E., Frankie, G. W. & Baker, H. G. 1994. A new classification for plant phenology based on flowering patterns in lowland tropical rain forest trees at La Selva, Costa Rica. *Biotropica*, 26: 141-159.
- Rakotomalaza, P. J. & Messmer, N. 1999. Structure and floristic composition of the vegetation in the Réserve Naturelle Intégrale d'Andohahela Madagascar. In A floral and faunal inventory of the Réserve Naturelle Intégrale d'Andohahela, Madagascar: With reference to elevational variation, ed. S. M. Goodman. *Fieldiana: Zoology*, new series, 94: 51-96.
- Rakotondranary, J. S., Hapke, A. & Ganzhorn, J. U. 2011. Diversity of *Microcebus* spp. along an environmental gradient. *International Journal of Primatology*, 32: 1037-1057. DOI 10.1007/s10764-011-9521-z
- Rasoarimanana, J. 2005. Suivi des lémuriens diurnes dans le Parc National d'Andohahela. *Lemur News*, 10: 27-29.
- Ratovonamana, R. Y., Rajeriarison, C., Roger, E. & Ganzhorn, J. U. 2011. Phenology of different vegetation types in Tsimanampetsotsa National Park, southwestern Madagascar. *Malagasy Nature*, 5: 14-38.
- Rohner, U. & Sorg, J.-P. 1987. Observation phénologique en forêt dense sèche. Fiche technique N° 13. Tome 2. Centre de formation professionnelle forestière, Morondava.

- Saxe, H., Cannell, M. G. R., Johnsen, O., Ryan, M. G.
 & Vourlitis, G. 2001. Tree and forest functioning in response to global warming. *New Phytologist*, 149: 369-399.
- Seghieri, J., Floret, C. & Pontanier, R. 1995. Plant phenology in relation to water availability: Herbaceous and woody species in the savannas of Northern Cameroon. *Journal of Tropical Ecology*, 11: 237-254.
- Sorg, J.-P. & Rohner, U. 1996. Climate and phenology of the dry deciduous forest at Kirindy, In Ecology and economy of a tropical dry forest in Madagascar, eds. J. U. Ganzhorn & J.-P. Sorg. *Primate Report*, 46: 57-80.
- Sorg, J.-P. & Rohner, U. 2002. Cycles phénologiques des arbres de la forêt dense sèche dans la région de Marofandilia/Morondava. Eidgenössische Technische Hochschule, Zürich.
- Sitte, P., Weiler, E., Kadereit, J. W. Bresinsky, A. & Körner, C. 2002. Strasburger: Lehrbuch der Botanik für Hochschulen. 35. Auflage. Spektrum Akademischer Verlag, Heidelberg.
- van Schaik, C. P., Terborgh, J. W. & Wright, S. J. 1993. The phenology of tropical forests: Adaptive significance and consequences for primary consumers. *Annual Review of Ecology and Systematics*, 24: 353-377.
- Vincelette, M., Dumouchel, J., Giroux, J. & Heriarivo, R. 2007. The Tolagnaro (Fort Dauphin) region: A brief overview of the geology, hydrology, and climatology. In Biodiversity, ecology and conservation of littoral forest ecosystems in southeastern Madagascar, Tolagnaro (Fort Dauphin), eds. J. U. Ganzhorn, S. M. Goodman & M. Vincelette, pp. 9-17. Smithsonian Institution Press, Washington, D.C.
- Wright, J. S. & van Schaik, C. P. 1994. Light and phenology of tropical trees. *The American Naturalist*, 143: 192-199.
- Wright, P. C. 1999. Lemur traits and Madagascar ecology: Coping with an island environment. Yearbook of Physical Anthropology, 42: 31-72.

Appendix 1. Number of individual trees observed in each vegetation type within the Andohahela National Park. Scientific names and taxonomy are based on <u>http://www.ville-ge.ch/musinfo/bd/cjb/africa/recherche.php?langue=an</u>.

		Number of in each	dividual trees	
Family	Species	Gallery forest	Transitional forest	Xerophytic bush
Anacardiaceae	Abrahamia grandidieri	27		
	Mangifera indica	3		
	Operculicarya decaryi		2	17
	Poupartia silvatica			1
	Rhus taratana			1
Apocynaceae	Cerbera venenifera	3		2
	Pachypodium lamerei var. lamerei			18
	Rauvolfia media			1
Asteraceae	Dicoma grandidieri		1	1
Bignoniaceae	Rhigozum madagascariense		5	1
Brassicaceae	Maerua filiformis		1	
Buddlejaceae	Androya decaryi		1	1
	Nuxia oppositifolia	2		
Burseraceae	Commiphora brevicalyx		6	109
	Commiphora humbertii		-	5
	Commiphora marchandii			32
	Commiphora simplicifolia			19
	Commiphora stellulata			13
Celastraceae	Cassine micrantha		1	12
Coldonacedo	Salvadoropsis arenicola		I.	2
Combretaceae	Terminalia fatraea			3
Compretaceae	Terminalia gracilipes			
	Terminalia seyrigii	2		5
Crassulaceae	Kalanchoe beharensis	3		1
Didiereaceae	Alluaudia ascendens			1
Didiereaceae	Alluaudia ascendens Alluaudia dumosa		2	42
	Alluaudia dumosa Alluaudia humbertii			5
				1
Thomason	Alluaudia procera			62
Ebenaceae	Diospyros danguyana			31
	Diospyros humbertiana	1		
	Diospyros myrtifolia		1	9
Euphorbiaceae	Croton menabeensis			2
	Euphorbia intisy			2
	Euphorbia leucodendron		1	9
	Euphorbia plagiantha			26
Euphorbiaceae	Euphorbia pyrifolia			2
	Euphorbia stenoclada		1	2
Fabaceae	Albizia commiphoroides			3
	Albizia gummifera	1		
	Albizia tulearensis	1		
	Albizia viridis		3	1
	Cordyla madagascariensis			11
	Dalbergia pervillei			1
	Mimosa delicatula			3
	Mimosa grandidieri			5
	Senna viguierella			1
	Sesbania rostrata	1		
	Vaughania interrupta		3	4
Hernandiaceae	Gyrocarpus americanus		-	26
Loganiaceae	Strychnos decussata			20
5	Strychnos madagascariensis			3

Appendix 1. (cont)

		Number of inc each	dividual trees	
Family	Species	Gallery forest	Transitional forest	Xerophytic bush
Malvaceae	Adansonia za			2
	Dombeya valafotsy			1
	Helmiopsis hily	1		7
	Humbertiella henricii			3
	Capuronianthus mahafalensis		1	2
	Melia azedarach	1		
	Neobeguea mahafaliensis			4
	Quivisianthe papinae		1	
Montiniaceae	Grevea madagascariensis			1
Myrtaceae	Eugenia jambolana	6		
Oleaceae	Noronhia ovalifolia			1
Pandanaceae	Pandanus dauphinensis	1		
Pedaliaceae	Uncarina grandidieri		5	
Ptaeroxylaceae	Cedrelopsis microfoliolata		2	
Rhamnaceae	Berchemia discolor			1
Rubiaceae	Breonadia salicina	9		
	<i>Canthium</i> sp. 1		7	3
	Hymenodictyon decaryi			1
	Rothmannia sp.			1
Rutaceae	Cedrelopsis grevei		17	15
Salicaceae	Homalium tetramerum			6
Salvadoraceae	Salvadora angustifolia			1
Sapotaceae	Sideroxylon beguei			8
Sphaerosepalaceae	Rhopalocarpus lucidus			1
Tiliaceae	Grewia androyensis			1
Urticaceae	Obetia madagascariensis			3

Appendix 2. Phenology of tree species in the xerophytic bush from September 2007 to April 2009 in the Andohahela National Park.

Scientific name	Family	Phenophase	Sep_07	Oct_07	Nov 07	Dec 07	Jan 08	Feb 08		Apr_08	May 08	Jun 08	Jul 08	Aug 08	Sep_08	Oct_08		Dec_08	Jan 09	Feb_09	Mar 09
Operculicarya decaryi	Anacardiaceae	Leaves Flowers Fruits																			
Rhus taratana	Anacardiaceae	Leaves Flowers Fruits												1							
Poupartia silvatica	Anacardiaceae	Leaves Flowers Fruits				5									ŧ		11.				
Rauvolfia media	Apocynaceae	Leaves Flowers Fruits		1999	1	I								I			Ⅲ				
Cerbera venenifera	Apocynaceae	Leaves Flowers Fruits				1					Ш					Ⅲ	Ш				
Pachypodium lamerei var. lamerei	Apocynaceae	Leaves Flowers Fruits																			
Dicoma grandidieri	Asteraceae	Leaves Flowers Fruits				1															
Rhigozum madagascariense	Bignoniaceae	Leaves Flowers Fruits			#									1	1						
Androya decaryi	Buddlejaceae	Leaves Flowers Fruits													ŧ	1					
Commiphora marchandii	Burseraceae	Leaves Flowers Fruits				H										////				=	
Commiphora brevicalyx	Burseraceae	Leaves Flowers Fruits																		111	
Commiphora simplicifolia	Burseraceae	Leaves Flowers Fruits		14.4		#						Ⅲ	1			#					
Commiphora stellulata	Burseraceae	Leaves Flowers Fruits	11.						#				1			Ⅲ				#	
Commiphora humbertii	Burseraceae	Leaves Flowers Fruits										ľ					100		11.		
Salvadoropsis arenicola	Celastraceae	Leaves Flowers Fruits				Ⅲ	Ⅲ			Ⅲ	Ⅲ	Ⅲ	1					1		Ⅲ	

Appendix 2. (cont.)

Scientific name	Family	Phenophase	Sep_07	Oct_07	Nov 07	Dec_07	Jan_08	Feb_08	Mar_08	Apr_08	May_08	Jun_08	Jul 08	Aug_08	Sep_08	Oct_08	RO NON	Dec_08	Jan_09	Feb 09	Mar 09
Terminalia fatraea	Combretaceae	Leaves Flowers Fruits																			
Terminalia seyrigii	Combretaceae	Leaves Flowers Fruits											Ⅲ	Ⅲ	Ⅲ		#			#	
Terminalia gracilipes	Combretaceae	Leaves Flowers Fruits																1			
Kalanchoe beharensis	Crassulaceae	Leaves Flowers Fruits	2.62	1					III												
Alluaudia procera	Didiereaceae	Leaves Flowers Fruits										in the second								##	
Alluaudia dumosa	Didiereaceae	Leaves Flowers Fruits																			
Alluaudia humbertii	Didiereaceae	Leaves Flowers Fruits																		0	
Alluaudia ascendens	Didiereaceae	Leaves Flowers Fruits																			
Diospyros myrtifolia	Ebenaceae	Leaves Flowers Fruits																			
Diospyros danguyana	Ebenaceae	Leaves Flowers Fruits	100										Ш								
Euphorbia leucodendron	Euphorbiaceae	Leaves Flowers Fruits																			
Euphorbia plagiantha	Euphorbiaceae	Leaves Flowers Fruits		à																	
Homalium tetramerum	Salicaceae	Leaves Flowers Fruits											=								
Euphorbia intisy	Euphorbiaceae	Leaves Flowers Fruits			I													1			
Euphorbia stenoclada	Euphorbiaceae	Leaves Flowers Fruits			///	ŝ															
Croton menabeensis	Euphorbiaceae	Leaves Flowers Fruits															1011				

Appendix 2. (cont.)

Scientific name	Family	Phenophase	Sep_07	Oct_07	Nov 07	Dec 07	Jan 08	Feb 08	Mar 08	 Apr_00	May_08	Jun_08	Jul 08	Aug 08	Sen 08	ach an	Oct_08	ON NON	Dec_08	Jan 09	Feb_09	Mar_09	Apr_09
Euphorbía pyrifolia	Euphorbiaceae	Leaves Flowers					₩			ai t	***	***	#		ŧ	-		-					#
Albizia viridis	Fabaceae	Fruits Leaves Flowers		_		ĺ	Ⅲ										I						
Grewia androyensis	Malvaceae	Fruits Leaves Flowers					Ⅲ			#									1		₩	Ⅲ	#
Senna viguierella	Fabaceae	Fruits Leaves Flowers				1	1	#							ŧ			_		1			#
Cordyla madagascariensis	Fabaceae	Fruits Leaves Flowers Fruits		///			▦	Ⅲ			Ш				ŧ	~~~~		"	1		Ⅲ		₿
Mimosa delicatula	Fabaceae	Leaves Flowers Fruits					₩								ŧ			1					#
Mimosa grandidieri	Fabaceae	Leaves Flowers Fruits					₩									#							#
Dalbergia pervillei	Fabaceae	Leaves Flowers Fruits				1	#			#							Ĩ	+					#
Albizia commiphoroides	Fabaceae	Leaves Flowers Fruits					Ħ							1			#						
Neobeguea mahafaliensis	Meliaceae	Leaves Flowers								ŧ				1			*	=	=	=	Ш		#
Gyrocarpus americanus	Hernandiaceae	Fruits Leaves Flowers Fruits								I											Ш		#
Strychnos madagascariensis	Loganiaceae	Leaves Flowers Fruits				Ш	Ⅲ			#		=						Ш	Ш	Ш	ш		#
Strychnos decussata	Loganiaceae	Leaves Flowers Fruits	Ħ	III	#											#		Ħ					Ħ
Helmiopsis hily	Malvaceae	Leaves Flowers Fruits			#	1					_		#	Ⅲ	ŧ.,,,								₿
Humbertiella henricii	Malvaceae	Leaves Flowers Fruits				ļ	#					=		ŧ				1					#
Adansonia za	Malvaceae	Leaves Flowers Fruits													I			1					Ⅲ

Appendix 2.(cont.)

Scientific name	Family	Phenophase	Sep_07	Oct_07	Now 07	Dec 07	Jan 08	Feb 08	Mar_08	Apr 08	Mav 08	Jun 08		80 Inc	Sen 08	2222	Oct_08	 Dec_08	Jan_09	Feb_09	Mar_09 Apr_09
Dombeya valafotsy	Malvaceae	Leaves Flowers Fruits					₩			#			#	#						#	
Capuronianthus mahafalensis	Meliaceae	Leaves Flowers Fruits												I			Ŧ				
Grevea madagascariensis	Montiniaceae	Leaves Flowers Fruits											=		ŧ		//,				
Noronhia ovalifolia	Oleaceae	Leaves Flowers Fruits	aves wers its aves wers its aves wers its aves i																		
Berchemia discolor	Rhamnaceae	Leaves Flowers Fruits																			
Hymenodictyon decaryi	Rubiaceae	Leaves Flowers Fruits																			
Rhotmania sp.	Rubiaceae	Leaves Flowers Fruits																			
Canthium sp 1.	Rubiaceae	Leaves Flowers Fruits					Ħ				#		1				ŧ				
Cedrelopsis grevei	Rutaceae	Leaves Flowers Fruits	10			1	Ⅲ			#						1	1	1			
Salvadora angustifolia	Salvadoraceae	Leaves Flowers				7	₩			#			I		1		//,				
Sideroxylon beguei	Sapotaceae	Fruits Leaves Flowers		///	H									∎		ĺ		-			
Rhopalocarpus lucidus	Sphaero- Sepalaceae	Fruits Leaves Flowers Fruits		<i>"</i>																	
Vaughania interrupta	Fabaceae	Leaves Flowers Fruits																			
Obetia madagascariensis	Urticaceae	Leaves Flowers Fruits				#								#			Ĭ				

Appendix 3. Phenology of tree species in the gallery forest from October 2007 to April 2009 in the Andohahela National Park. The column for September and October 2007 has been added to facilitate comparisons with the other sites.

Scientific name	Family	Phenophase	Sep_07	Oct 07 Nov 07	Dec 07	FeB 08	Mar_08	Mai 08	30 nn	Aug 08	Sep_08	Oct_08 Nov_08	Dec 08	Fev 09	Mar_09 Apr 09
Abrahamia grandidieri	Anacardiaceae	Leaves Flowers Fruits		#						ŧ		#		III	
Cerbera venenifera	Apocynaceae	Leaves Flowers Fruits		1	▦▦										
Terminalia seyrigil	Combretaceae	Leaves Flowers Fruits			₩						1	#			
Diospyros humbertiana	Ebenaceae	Leaves Flowers Fruits		#					₩			#			
Albizia tulearensis	Fabaceae	Leaves Flowers Fruits			Ħ		Ⅲ		ŧ						
Albizia gummifera	Fabaceae	Leaves Flowers Fruits					₩		1			#			
Sesbania rostrata	Fabaceae	Leaves Flowers Fruits		///	#		₩					,,,#			
Melia azedarach	Fabaceae	Leaves Flowers Fruits									1		###		
Nuxia oppositifolia	Loganiaceae	Leaves Flowers Fruits		#							1	₩			
Helmiopsis hily	Malvaceae	Leaves Flowers Fruits									₩	#			
Eugenia jambolana	Myrtaceae	Leaves Flowers Fruits		#						#	///,	#			
Pandanus dauphinensis	Pandanaceae	Leaves Flowers Fruits			Ħ						1		#		
Breonadia salicina	Rubiaceae	Leaves Flowers Fruits		#							1		Ħ		
Mangifera indica	Anacardiaceae	Leaves Flowers Fruits		#											

Appendix 4. Phenology of tree species in the transitional forest from October 2007 to April 2009 in the Andohahela National Park. Records started in November 2007; the columns for September and October 2007 have been added to facilitate comparisons with the other sites. No data are available for April until June 2008.

Scientific name	Family	Phenophase	Sep_07	Oct_07	Nov 07	Dec 07	Jan_08	Feb_08	Mar_08	Apr_08	May_08	Jun_08	Jul_08	Aug 08	Sep_08	Oct_08	Nov_08	Dec_08	Jan_09	Feb 09	Mar_09	Apr 09
Operculicarya decaryi	Anacardiaceae	Leaves Flowers Fruits			-		Ħ	Ī	Ē					Ħ	0,		-	Ħ	Í			ŧ
Dicoma grandidieri	Asteraceae	Leaves Flowers Fruits			1	₩	₩										₩					#
Rhigozum madagascariense	Bignoniaceae	Leaves Flowers Fruits			11								///,					₩		₩		#
Maerua filiformis	Brassicaceae	Leaves Flowers Fruits		10.00	"		₩									///.	#	₩		₩		ŧ
Androya decaryi	Buddlejaceae	Leaves Flowers Fruits				1	₩	₩					₩	#	2		#	₩		₩		ŧ
Commiphora brevicalyx	Burseraceae	Leaves Flowers Fruits				"	##										#	Ⅲ		₩		#
Cassine micrantha	Celastraceae	Leaves Flowers Fruits					₩	₩									#	₩		₩		#
Alluaudia ascendens	Didiereaceae	Leaves Flowers Fruits					#	₩						///			₩	₩		₩		#
Diospyros myrtifolia	Ebenaceae	Leaves Flowers Fruits					₩										#	₩		₩		#
Euphorbia leucodendron	Euphorbiaceae	Leaves Flowers Fruits			///								///,									
Euphorbia stenoclada	Euphorbiaceae	Leaves Flowers Fruits																				
Albizia viridis	Fabaceae	Leaves Flowers Fruits			///		##	₩					##	1		#		Ⅲ				#
Quivisianthe papinae	Meliaceae	Leaves Flowers Fruits				1	Ⅲ							₩				₩		₩		#
Capuronianthus mahafalensis	Meliaceae	Leaves Flowers Fruits					#							##	5	1	##					ŧ
Uncarina grandidieri	Pedaliaceae	Leaves Flowers Fruits					#	Ⅲ					11.				₩	Ⅲ				ŧ

Appendix 4. (cont.)

Scientific name	Family	Phenophase	Sep_07	Oct_07	Nov_07	Dec 07	Jan_08	Feb_08	Mar_08	Apr_08	May_08	Jun_08	Jul_08	Aug 08	Sep_08	Oct_08	Nov_08	Dec_08	Jan_09	Feb 09	Mar_09	Apr_09
Cedrelopsis microfoliolata	Ptaeroxylaceae	Leaves Flowers Fruits				2	Ⅲ										Ⅲ					
Cedrelopsis grevei	Rutaceae	Leaves Flowers Fruits				///	Ⅲ							Ш								
Vaughania interrupta	Fabaceae	Leaves Flowers Fruits					Ⅲ															#